

DEPARTMENT OF THE ARMY U.S. ARMY CORPS OF ENGINEERS, SACRAMENTO DISTRICT 1325 J STREET SACRAMENTO CA 95814-2922

408 Permission Section

PUBLIC NOTICE

REQUEST FOR PERMISSION TO ALTER A U.S. ARMY CORPS OF ENGINEERS PROJECT UNDER SECTION 408

TITLE: Reclamation District 1001 Natomas Cross Canal Berm and Channel Enhancements (19699)

PUBLIC NOTICE COMMENT PERIOD:

Begins: January 04, 2024 Ends: February 03, 2024

REQUESTER: In compliance with U.S.C. Title 33, Chapter 9, Subchapter 1, Section 408, the Reclamation District 1001 (RD 1001) (requester) has requested permission through the Central Valley Flood Protection Board (CVFPD) (non-federal sponsor of the federally authorized project) from the U.S. Army Corps of Engineers (USACE) to alter the Sacramento River Flood Control Project, an existing federal flood risk management project, authorized by the Flood Control Act of 1917.

LOCATION: Natomas Cross Canal, Sutter County, California (Attachments 1-4)

REQUESTER'S PROPOSED ACTON: The proposed project's purpose is intended to reduce flood risk, provide significant fish and wildlife habitat benefits, and protect local agricultural and riparian landscapes along the Natomas Cross Canal (NCC). The NCC is a man-made flood control channel originally constructed in 1912, consisting of a canal and the placement of spoils to act as levees. The project would improve flood protection by constructing 17,100 linear feet (15 acres) of buttress along portions of the NCC north levee and planting riparian trees in select locations to act as natural wind-induced wave defense. Additionally, the project would focus on creating 16 acres of non-natal rearing habitat for Sacramento River winter-run Chinook Salmon with potential secondary benefits to other native flora and fauna. This habitat enhancement would be accomplished by lowering portions of three existing islands within the NCC (these islands currently function as terrestrial habitat only) to allow backwater from the Sacramento River to seasonally inundate, creating low-velocity off-channel habitat for the juvenile life-stage of winter-run Chinook Salmon. The habitat enhancement of the islands would involve grading and strategic riparian plantings. Select agricultural diversions in the NCC would be screened to prevent fish entrainment.

ENVIRONMENTAL IMPACTS OF PROPOSED ACTION:

The proposed project is located within the Natomas Cross Canal (NCC), upstream from the confluence with the Sacramento River to State Route 99. The proposed project area contains include riparian woodland and scrub, freshwater marsh, and grassland vegetation communities. The proposed project is intended to improve the stability of the north levee for flood protection and address salmonid habitat limiting factors on the NCC. The proposed project would improve flood protection by constructing a buttress along portions of the NCC north levee and planting riparian trees in select locations lacking riparian vegetation to act as natural wind-induced wave defense, in addition to also enhancing ecosystem processes with a focus on creating non-natal rearing habitat for Sacramento River winter-run Chinook salmon with potential ancillary benefits to other salmonids, green sturgeon, and other native flora and fauna. Select agricultural diversions in the NCC would be screened to prevent fish entrainment.

To comply with Section 7 of the Endangered Species Act (ESA), USACE will review biological materials for this project and consult with the United States Fish and Wildlife Service, as appropriate. USACE has determined there would be in-water work associated with this project; therefore, USACE will consult with National Marine Fisheries Service under Section 7 the of the ESA and under Section 305 of the Magnuson-Stevens Fishery Conservation and Management Act, as appropriate.

Potentially eligible cultural resources may be affected by the proposed project. USACE will initiate consultation with the State Historic Preservation Officer and Native American Tribes under Section 106 of the National Historic Preservation Act, as appropriate.

AUTHORITY: The authority to grant permission for temporary or permanent use, occupation or alteration of any USACE civil works project is contained in Section 14 of the Rivers and Harbors Act of 1899, as amended, codified at 33 U.S.C. 408 ("Section 408"). Section 408 authorizes the Secretary of the Army, on the recommendation of the Chief of Engineers, to grant permission for the alteration or occupation or use of a USACE project if the Secretary determines that the activity will not be injurious to the public interest and will not impair the usefulness of the project. The Secretary of Army's authority under Section 408 has been delegated to the USACE, Chief of Engineers. The USACE Chief of Engineers has further delegated the authority to the USACE, Directorate of Civil Works and Division and District Engineers, depending upon the nature of the activity.

LIMITS OF SECTION 408 AUTHORITY: A requester has the responsibility to acquire all other permissions or authorizations required by federal, state, and local laws or regulations, including any required permits from the USACE Regulatory Program under Section 10 of the Rivers and Harbors Act of 1899 (33 U.S.C. 403), Section 404 of the Clean Water Act (33 U.S.C. Section 1344), and/or Section 103 of the Marine Protection, Research and Sanctuaries Act of 1972 (33 U.S.C. 1413). In addition, an approval under Section 408 does not grant any property rights or exclusive privileges nor does it authorize any injury to the property or rights of others.

EVALUATION FACTORS: The decision whether to grant the requested permission for project alteration under Section 408 will be based on several factors. That decision will reflect the national concern for both protection and utilization of important resources. The benefit which reasonably may be expected to accrue from the proposal must be balanced against its reasonably foreseeable detriments. Review of requests for alteration will be reviewed by a USACE technical review team considering the following factors:

1) Impair the Usefulness of the Project Determination. The review team will determine if the proposed alteration would limit the ability of the USACE project to function as authorized, or would compromise or change any authorized project conditions, purposes or outputs. In order for an alteration to be approved, the requester must demonstrate that the alteration does not impair the usefulness of the federally authorized project.

2) Injurious to the Public Interest Determination. Proposed alterations will be reviewed to determine the probable impacts, including cumulative impacts, on the public interest. Factors that may be relevant to the public interest evaluation depend upon the type of USACE project being altered and the nature of the proposed alteration and may include, but are not limited to, such things as conservation, economic development, historic properties, cultural resources, environmental impacts, water supply, water quality, flood hazards, floodplains, residual risk, induced damages, navigation, shore erosion or accretion, and recreation. This evaluation will consider information received from the interested parties, including tribes, agencies, and the public. The benefits that reasonably may be expected to accrue from the proposal must be compared against its reasonably foreseeable detriments. The decision whether to approve an alteration will be determined by the consideration of whether benefits are commensurate with risks and by the net impact of the alteration on the public interest using the public interest factors.

3) Environmental Compliance. A decision on a Section 408 request is a federal action, and therefore subject to the National Environmental Policy Act (NEPA) and other environmental compliance requirements. While USACE is responsible for ensuring environmental compliance, the requester is responsible for providing all information that the Sacramento District identifies as necessary to satisfy all applicable federal laws, executive orders, regulations, policies, and procedures. NEPA and other analysis completed to comply with other environmental statutes (e.g. Endangered Species Act) should be commensurate with the scale and potential effects of the activity that would alter the USACE project. The Sacramento District will work with the requester to determine the requirements, which will be scaled to the likely impacts of the proposed alteration and should convey the relevant considerations and impacts in a concise and effective manner.

PUBLIC INVOLVEMENT: The purpose of this notice is to solicit comments from the public; federal, state, and local agencies and officials; tribes; and other interested parties regarding the Reclamation District 1001 Natomas Cross Canal Berm and

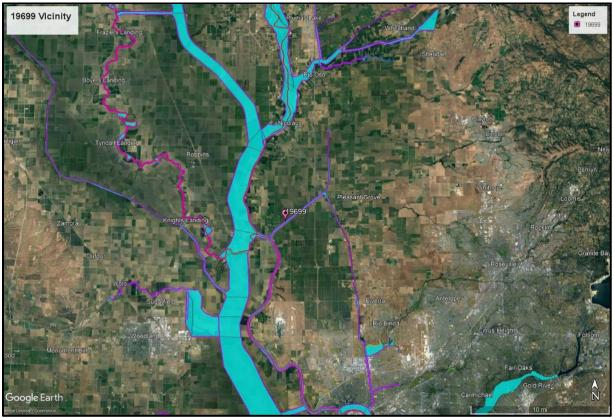
Channel Enhancements project, a proposed alteration to an existing federally authorized project. Comments received within 30 days of publication of this notice will be used in the evaluation of potential impacts of the proposed action on important resources and in the evaluation of whether the proposed alteration would be injurious to the public interest and/or would impair the usefulness of the authorized project. Only the specific activities that have the potential to occupy, use or alter the Sacramento River Flood Control Project will be evaluated. Please limit comments to the area of the alteration and those adjacent areas that would be directly or indirectly affected by the alteration to the Sacramento River Flood Control Project. Please note that all comment letters received are subject to release to the public through the Freedom of Information Act.

SUBMITTING COMMENTS: Written comments, referencing Identification Number 19699 must be submitted to the office listed below on or before February 03, 2024.

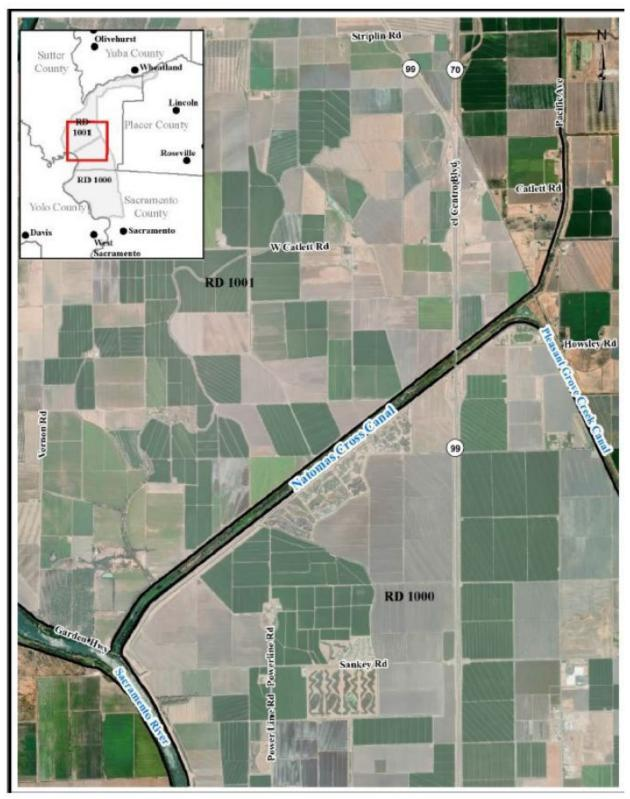
Madeline Huffman U.S. Army Corps of Engineers, Sacramento District 1325 J Street, Room 1460 Sacramento, California 95814-2922

Email: CESPK-408-PN@usace.army.mil

Attachments:



1) General vicinity map

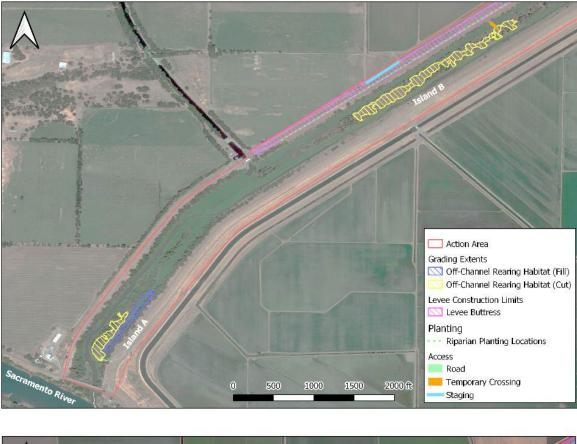


2) Proposed project location map

Project Location



3) Approximate project footprint map





4) Action Area